Schedule 6

Site Plan



PROJECT EXTERIOR PARCEL LINE PROJECT INTERIOR

PARCEL LINE EXISTING ROAD

PLAN

SITE

CONCEPTUAL

OVERALL

NORTH CAROLINA

TRANSMISSION LINE

CONCEPTUAL SOLAR ARRAY

> CONCEPTUAL FENCE LINE

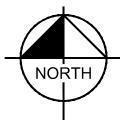
MAXIMUM POTENTIAL AREA OF DEVELOPMENT **EXISTING** LANDSCAPE BUFFER

PROPOSED LANDSCAPE BUFFER

> **PROPERTY** SETBACK

> > DITCHES

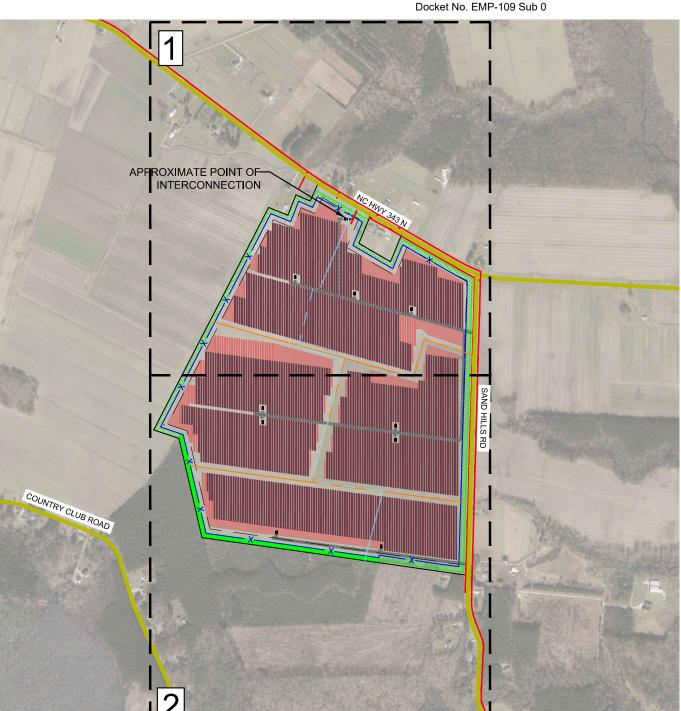
CHANGES TO CONCEPTUAL PLAN COULD REQUIRE THE LOCATION OF PANELS TO BE REARRANGED WITHIN THE POTENTIAL AREA OF DEVELOPMENT.

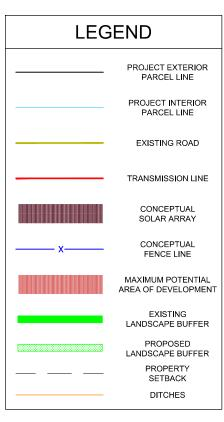


GRAPHIC SCALE IN FEET 500 1000 2000

CAMDEN SOLAR

CAMDEN COUNTY



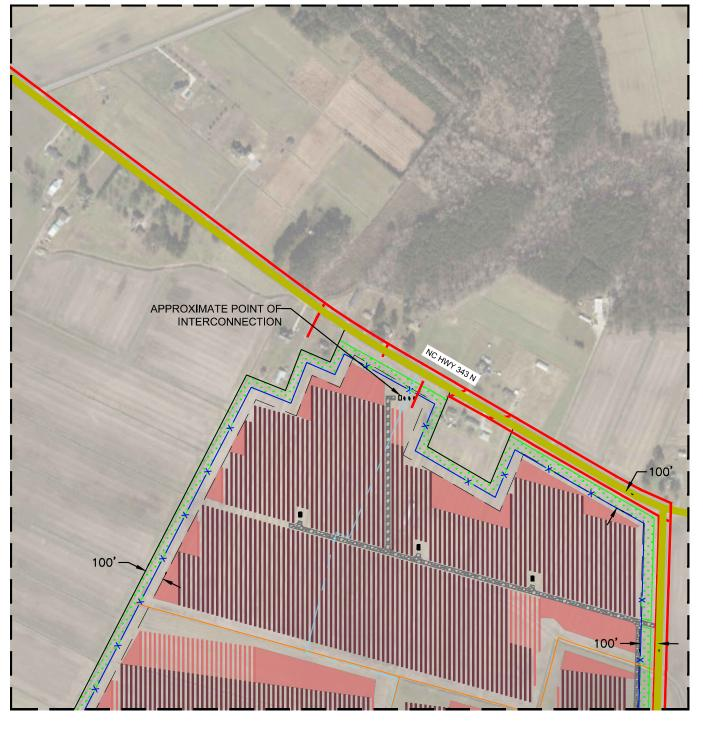


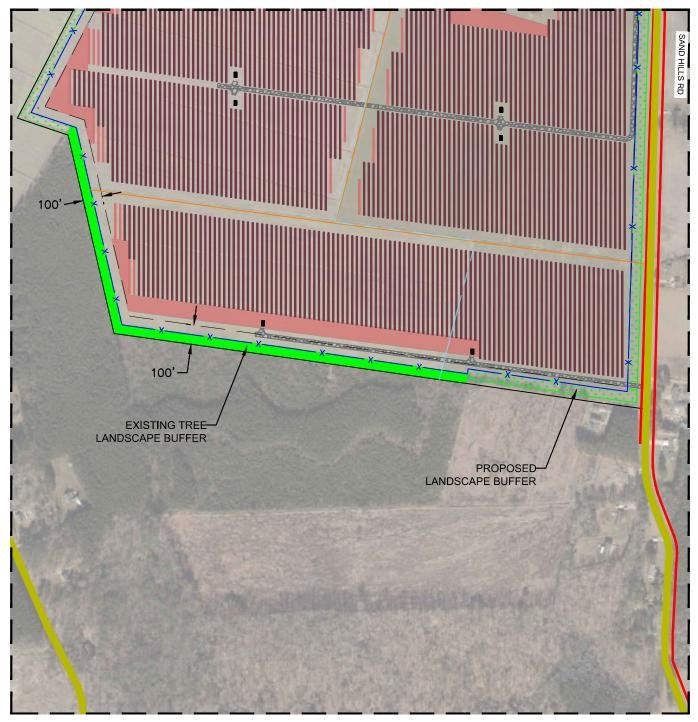
NOTES

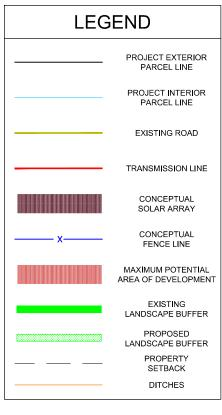
 CHANGES TO CONCEPTUAL PLAN COULD REQUIRE THE LOCATION OF PANELS TO BE REARRANGED WITHIN THE POTENTIAL AREA OF DEVELOPMENT.



GRAPHIC SCALE IN FEET 0 250 500 1000







NOTES

 CHANGES TO CONCEPTUAL PLAN COULD REQUIRE THE LOCATION OF PANELS TO BE REARRANGED WITHIN THE POTENTIAL AREA OF DEVELOPMENT.



